

BAY AREA VOTING ANALYSIS

PROPOSITION 21

2010 General Election

Created by Alexandra Barnish GreenInfo Network

May 9, 2011

INTRODUCTION

GreenInfo Network was asked by California State Coastal Conservancy and San Francisco Restoration Authority to analyze voting patterns of Proposition 21 in the Bay Area. California Proposition 21, a Vehicle License fee for Parks Act, was on the November 2, 2010 ballot and was defeated. Prop 21 would have increased vehicle license fees in California by \$18 a year in order to raise about \$500 million a year in a dedicated fund for state parks.

To do so GreenInfo acquired 2010 General Election data by voting precincts and aggregated the results to city and county levels. Presented are the analysis methods, the basic findings of the voting patterns (in maps and charts), and some initial data observations that could be further explored in the next phase.

PROJECT PHASES

- Phase I: collect data
- Phase II: data analysis, initial findings/summaries
- Phase III: analyze voting patterns in assemblages of cities or precincts

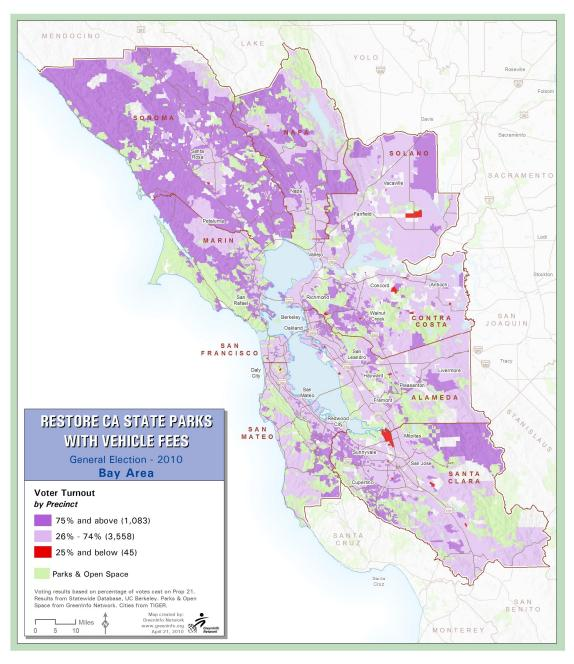
METHODS

California voting results for the 2010 General Election (Prop 21) and voting precinct boundaries were acquired from the UC Berkeley Statewide Database (http://swdb.berkeley.edu/geography.html). Bay Area counties (Alameda, Contra Costa, Marin, Napa, San Francisco, San Mateo, Santa Clara, Solano and Sonoma) and Prop 21 results were extracted from a California dataset for the project analysis. Precinct data calculations included voter turnout, number of votes for and against Prop 21, and votes in favor above 50%. Through spatial analysis, precincts were related to incorporated city boundaries and the project voting calculations were aggregated accordingly. Bay Area incorporated city boundaries were acquired from 2009 Census Tiger places (http://www.census.gov/geo/www/tiger/tgrshp2009/tgrshp2009.html), which defined a city's incorporated/unincorporated status. After combining the precinct data elements, voter turnout, number of votes for and against Prop 21, and votes in favor above 50% were calculated for each city. Parcel information for all nine Bay Area counties was available and aggregated to both the precinct and city boundaries. Parcel summations were calculated for precincts, cities, and counties. Where residential and commercial land use information was available (Marin, Napa, San Francisco, Santa Clara and Sonoma), parcel summations for these two land use groups were also calculated.

REPORTS BY PRECINCT

VOTER TURNOUT BY PRECINCT

This map shows voter turnout rate for the 2010 General Election by precinct. Voter turnout is calculated as the percentage of registered voters who actually cast a ballot on Election Day. Low turnout (<or= 25%) is highlighted in red; 1% of all precincts fell into this classification. High turnout (>or= 75%) is highlighted in dark purple; 23% of all precincts fell into this classification. North Bay counties (Marin, Sonoma, and Napa) had a high voter turnout. The average voter turnout for all precincts was 66% and the majority of precincts fell in this middle range.



VOTER TURNOUT BY PRECINCT

						100% Vote	er Turnout	with maio	ritv votes o	ast in favor	Prop 21, 31	precincts					
Precinct	Precinct Key		AssemD	Congrs	Senate	Registered	Total	Prop 21,	Prop 21,	Prop 21,	Voter		Prop 21,	In City	Total Parcel	Residential	Commercial
ID	(Incl. Co Code)	CountyName	istrict	District	District	Voters	Votes Cast	Votes No	Votes Yes	Total Votes	Turnout	151 151	Percent Yes	Boundary	Count	Parcel Count	Parcel Count
9492040	060019492040	Alameda	20	9	10	2	2	0	2	. 2	100.0	0.0	100.0	Out	8	no data	no data
9714	060139714	Contra Costa	14	10	7	1	. 1	0	1	. 1	100.0	0.0	100.0	Out	13	no data	no data
9797	060139797	Contra Costa	15	10	7	2	. 2	C	2	. 2	100.0	0.0	100.0	In	4	no data	no data
3374	060813374	San Mateo	21	14	11	. 5	5	0	3	3	100.0	0.0	100.0	Out	11	no data	no data
3711	060813711	San Mateo	21	14	11	. 3	3	C	3	3	100.0	0.0	100.0	Out	7	no data	no data
1570	060851570	Santa Clara	23	16	13	1	. 1	0	1	. 1	100.0	0.0	100.0	In	5	4	0
3736	060853736	Santa Clara	21	14	15	2	. 2	0	2	2	100.0	0.0	100.0	Out	1	1	. 0
5988	060855988	Santa Clara	27	15	15	3	3	0	3	3	100.0	0.0	100.0	Out	16	0	0
6224	060856224	Santa Clara	22	14	13	2	. 2	0	2	2	100.0	0.0	100.0	Out	20	16	1
6464	060856464	Santa Clara	28	16	13	1	. 1	C	1	. 1	100.0	0.0	100.0	Out	1	1	. 0
1003	060971003	Sonoma	7	6	3	1	. 1	0	1	. 1	100.0	0.0	100.0	In	2	1	. 0
3023	060973023	Sonoma	7	6	3	4	4	0	2	. 2	100.0	0.0	100.0	Out	5	3	1
7107	060977107	Sonoma	1	1	. 2	. 4	4	0	3	3	100.0	0.0	100.0	Out	8	7	0
7402	060977402	Sonoma	1	1	. 2	. 2	. 2	C) 2	. 2	100.0	0.0	100.0	Out	14	1	. 0
7551	060977551	Sonoma	1	6	2	. 8	8	C	8	8	100.0	0.0	100.0	Out	98	6	0
1144	060971144	Sonoma	7	1	. 2	. 8	8	1	. 7	8	100.0	12.5	87.5	In	4	4	0
5456	060855456	Santa Clara	28	16	15	6	6	1	. 5	6	100.0	16.7	83.3	Out	3	0	0
2873	060852873	Santa Clara	21	14	11	. 1	1	1	. 3	1	100.0	25.0	75.0	Out	3	3	0
7420	060977420	Sonoma	1	1	. 2	. 4	4	1	. 3	4	100.0	25.0	75.0	Out	8	2	. 0
3210	060813210	San Mateo	19	14	8	7	7	2	5	7	100.0	28.6	71.4	Out	12	no data	no data
9364020	060019364020	Alameda	16	9	9	6	6	2	. 4	6	100.0	33.3	66.7	In	10	no data	no data
312170	06055312170	Napa	7	1	. 2	: 6	6	2	. 4	6	100.0	33.3	66.7	Out	7	2	2 0
4311	060854311	Santa Clara	22	15	13	3	3	1	. 2	3	100.0	33.3	66.7	In	1	1	. 0
5746	060855746	Santa Clara	21	15	15	36	37	12	24	36	102.8	33.3	66.7	In	15	15	, О
6625	060856625	Santa Clara	24	14	. 15	3	3	1	. 2	. 3	100.0	33.3	66.7	In	2	1	. 0
5050	060975050	Sonoma	1	1	. 2	. 3	3	1	. 2	. 3	100.0	33.3	66.7	Out	23	0	0
7438	060977438	Sonoma	1	6	2	. 6	6	2	. 4	6	100.0	33.3	66.7	Out	8	6	0
7460	060977460	Sonoma	1	1	. 2	. 6	6	2	. 4	6	100.0	33.3	66.7	In	30	7	9
2001	060852001	Santa Clara	21	14	11	. 5	5 5	2	3	5	100.0	40.0	60.0	In	16	3	0
9839210	060019839210	Alameda	20	13	10	7	7	3	4	7	100.0	42.9	57.1	In	57	no data	no data
7557	060977557	Sonoma	1	6	2	. 7	7	3	4	7	100.0	42.9	57.1	In	10	10	0

VOTER TURNOUT BY PRECINCT

						100% Vote	er Turnout	with maio	rity votes o	ast against	Prop 21, 47	precincts					
Precinct	Precinct Key		AssemD	Congrs	Senate	Registered	Total	Prop 21,	Prop 21,	Prop 21,	Voter	Prop 21,	Prop 21,	In City	Total Parcel	Residential	Commercial
ID	(Incl. Co Code)	CountyName		_		Voters	Votes Cast		Votes Yes	Total Votes			Percent Yes	10000 10000000000000000000000000000000		Parcel Count	
	060019819110	Alameda	20			1		1						Out	2		no data
	060019867110	Alameda	18			6		6	0			100.0		Out	0		no data
	060019819010	Alameda	20			3						100.0		Out	12		no data
	060019498100	Alameda	20					_				100.0		Out	4		no data
_	060019510730	Alameda	15					-						Out	122		no data
	060019535000	Alameda	20									100.0		Out	1		no data
9528	060139528	Contra Costa	11			1		1			10-00-00-00-00-00-00-00-00-00-00-00-00-0	100.0			18		no data
9699	060139699	Contra Costa	15					3	0	3		100.0			21		no data
9728	060139728	Contra Costa	11			1		1	0	1		100.0		Out	21	100000000000000000000000000000000000000	no data
9755	060139755	Contra Costa	11			2		2	0			100.0		Out	5		no data
9752	060139752	Contra Costa	11			2		_	1 -			100.0			3		no data
9771	060139771	Contra Costa	14			3				-		100.0		Out	11	-	no data
9555	060139555	Contra Costa	15				_	_				100.0		Out	1		no data
9734	060139333	Contra Costa	14			2		-	_			100.0			1		no data
1936	060851936	Santa Clara	24			3		_				100.0			11	110 0000	
6411	060856411	Santa Clara	20			3			-		1-0-10-10-10-1			Out	8		
3789	060853789	Santa Clara	21	177000	7,771.00	1						100.0		Out	2		
4727	060854727	Santa Clara	24			2			1			100.0			1		
6401	060856401	Santa Clara	24			2						100.0		Out	5	200	_
92907	0609592907	Solano	7	7		2			_			100.0		Out	28		no data
7425	0609392907	Sonoma	1			3		5	1			100.0		Out	27		0
4054	060977423	Sonoma	1	_		2		_	_			100.0		Out	7		_
7213	060974034	Sonoma	6						1			100.0		Out	3		
7521	060977521	Sonoma	7			1		1	_			100.0		Out	22		
9730	060977321	Contra Costa	11	_		7		_	-			85.7		Out	41		no data
9686	060139730	Contra Costa	11	377.50		10			_	-		75.0	25.0		41		no data
3904	060139686		27		_							75.0		-	7		
		Santa Clara					1							1000	7		
6405	060856405	Santa Clara	20			4						75.0		Out			
5074	060975074	Sonoma	7			4		_						Out	21		
3790	060853790	Santa Clara	21			8			_			71.4	28.6		7		
1442	060851442	Santa Clara	23			3		_				69.2		Out			
	060019867300	Alameda	20				_		_			66.7		Out	40		no data
9497	060139497	Contra Costa	14			3			1			66.7		Out .	2		no data
9788	060139788	Contra Costa	15	_		3			_			66.7	33.3				no data
3761	060853761	Santa Clara	21			3	0.00		_			66.7	33.3	1000	5	100	
94327	0609594327	Solano	8			3		_		_		66.7	33.3	177/4		no data	no data
7304	060977304	Sonoma	7			3						66.7	33.3		14		
9507	060139507	Contra Costa	15									64.1		Out	148		no data
9508	060139508	Contra Costa	15									62.8		Out	176		no data
	060019447210	Alameda	18			5						60.0		Out	9		
1060	060971060	Sonoma	6			5						60.0		Out	4		
9673	060139673	Contra Costa	14			7		4				57.1	42.9		69		no data
92909	0609592909	Solano	7					4	_			57.1		Out	4		no data
9647	060139647	Contra Costa	11			4						50.0		Out	12		no data
3901	060853901	Santa Clara	27		100000	2			_		100000000000000000000000000000000000000	50.0		1000	1		
6624	060856624	Santa Clara	22			2			_	_		50.0			6		0
5071	060975071	Sonoma	7	6	5 2	6	6	3	3	6	100.0	50.0	50.0	Out	7	3	0

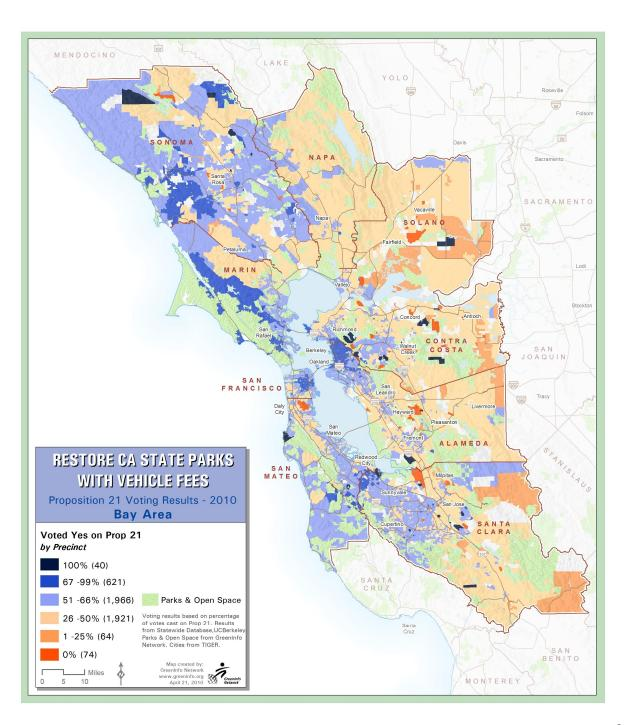
VOTER TURNOUT BY PRECINCT

								0% Voter	Turnout, 2	4 precincts							
Precinct	Precinct Key		AssemD	Congrs	Senate	Registered	Total	Prop 21,	Prop 21,	Prop 21,	Voter	Prop 21,	Prop 21,	In City	Total Parcel	Residential	Commercial
ID	(Incl. Co Code)	CountyName	istrict	District	District	Voters	Votes Cast	Votes No	Votes Yes	Total Votes	Turnout	Percent No	Percent Yes	Boundary	Count	Parcel Count	Parcel Count
9880300	060019880300	Alameda	20	13	10	2	. 0	0	0	0	0.0	0.0	0.0	Out	14	no data	no data
9394000	060019394000	Alameda	18	9	9	2	. 0	0	0	0	0.0	0.0	0.0	Out	40	no data	no data
9481530	060019481530	Alameda	18	13	10	3	0	0	0	0	0.0	0.0	0.0	Out	12	no data	no data
9481430	060019481430	Alameda	18	13	10	1	. 0	0	0	0	0.0	0.0	0.0	Out	1	no data	no data
9484000	060019484000	Alameda	18	13	10	2	. 0	0	0	0	0.0	0.0	0.0	Out	39	no data	no data
9772	060139772	Contra Costa	15	10	7	1	. 0	0	0	0	0.0	0.0	0.0	Out	18	no data	no data
9593	060139593	Contra Costa	11			3	0	0	0	0	0.0	0.0	0.0	Out	11	no data	no data
9569	060139569	Contra Costa	11	7	7	1	. 0	0	0	0	0.0	0.0	0.0	Out	15	no data	no data
9715	060139715	Contra Costa	14	10	7	2	. 0	0	0	0	0.0	0.0	0.0	Out	64	no data	no data
9705	060139705	Contra Costa	11		_	2	. 0	0	0	0	0.0	0.0	0.0	Out	13	no data	no data
9708	060139708	Contra Costa	14	10	7	2	. 0	0	U	O	0.0	0.0	0.0	In	86	no data	no data
9678	060139678	Contra Costa	14			0	0	0	0	0	0.0	0.0	0.0	Out	2	no data	no data
9668	060139668	Contra Costa	14			3	0	0	0	0	0.0	0.0	0.0	In	9	no data	no data
9560	060139560	Contra Costa	15	11	. 7	1	. 0	0	0	0	0.0	0.0	0.0	Out	8	no data	no data
312370	06055312370	Napa	7	1	. 2	2	. 0	0	0	0	0.0	0.0	0.0	Out	1	1	0
5902	060815902	San Mateo	12	12	8	1	. 0	0	0	0	0.0	0.0	0.0	Out	116	no data	no data
3917	060853917	Santa Clara	27	11	15	3	0	0	0	0	0.0	0.0	0.0	In	5	0	2
1238	060851238	Santa Clara	24	16	11	1	. 0	0	0	0	0.0	0.0	0.0	In	4	0	1
4430	060854430	Santa Clara	20	15	10	13	0	0	0	0	0.0	0.0	0.0	In	168	1	23
1460	060851460	Santa Clara	22	15	10	3	0	0	0	0	0.0	0.0	0.0	In	39	0	0
5507	060855507	Santa Clara	23	16	13	3	0	0	0	0	0.0	0.0	0.0	Out	13	11	0
95654	0609595654	Solano	8	10	5	2	. 0	0	0	0	0.0	0.0	0.0	In	5	no data	no data
92911	0609592911	Solano	8	7	2	1	0	0	0	0	0.0	0.0	0.0	Out	4	no data	no data
4030	060974030	Sonoma	1	1	. 2	1	0	0	0	0	0.0	0.0	0.0	Out	3	3	0

						Top 10 Pr	ecincts by	lowest Vot	er Turnout	t with votes	for/agains	t Prop 21					
Precinct	Precinct Key		AssemD	Congrs	Senate	Registered	Total	Prop 21,	Prop 21,	Prop 21,	Voter	Prop 21,	Prop 21,	In City	Total Parcel	Residential	Commercial
ID	(Incl. Co Code)	CountyName	istrict	District	District	Voters	Votes Cast	Votes No	Votes Yes	Total Votes	Turnout	Percent No	Percent Yes	Boundary	Count	Parcel Count	Parcel Count
9475210	060019475210	Alameda	20	9	9	6	1	0	1	1	16.7	0.0	100.0	Out	1	no data	no data
9360900	060019360900	Alameda	16	9	9	29	5	2	2	4	17.2	50.0	50.0	In	111	no data	no data
9438500	060019438500	Alameda	20	13	10	6	1	0	0	0	16.7	0.0	0.0	In	28	no data	no data
9823020	060019823020	Alameda	20	13	10	5	1	1	0	1	20.0	100.0	0.0	In	11	no data	no data
9685	060139685	Contra Costa	11	7	7	17	1	0	1	1	5.9	0.0	100.0	In	6	no data	no data
9580	060139580	Contra Costa	11	10	7	5	1	0	1	1	20.0	0.0	100.0	Out	13	no data	no data
9517	060139517	Contra Costa	15	10	7	198	32	18	12	30	16.2	60.0	40.0	Out	8	no data	no data
1459	060851459	Santa Clara	22	16	10	9	1	0	1	1	11.1	0.0	100.0	In	11	0	0
4218	060854218	Santa Clara	22	15	13	352	55	23	32	55	15.6	41.8	58.2	In	47	22	. 7
3847	060853847	Santa Clara	24	15	15	5	1	1	0	1	20.0	100.0	0.0	In	267	263	0

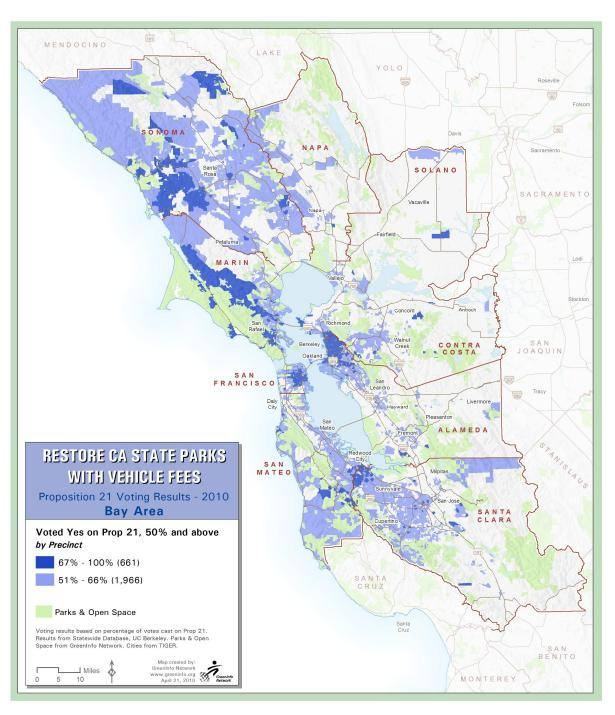
PRECINCTS WITH VOTES IN FAVOR OF PROP 21

This map shows the percentage of votes per precinct in favor of Prop 21 (voted yes). Three classifications above and below a 50% threshold were defined, with extremes of 0% and 100% in favor highlighted. Measures of zero percent on Prop 21 do not necessarily indicate voters were opposed. Not all voters actually vote for each proposition on the ballot, 0% can represent both the opposition to and absence of votes for Prop 21. The average votes in favor for all precincts were 256, and overall 56% supported the proposition with a majority vote (more than 50% votes yes).



PRECINCTS WITH MAJORITY VOTE IN FAVOR OF PROP 21

This map shows precincts with greater than 50% votes in favor of Prop 21. The majority of voters in a given precinct support Prop 21 if more than 1/2 of the total votes cast were in favor. Over half (56%) of all precincts in the Bay Area voted majority in favor of Prop 21; with considerable support coming from the North Bay (Marin and Sonoma Counties) and the Peninsula (San Mateo and Santa Clara Counties). Those precincts with > 2/3 majority in favor are highlighted in dark blue and represent 14% of all Bay Area voting precincts.



PRECINCTS WITH UNANIMOUS VOTES FOR OR AGAINST PROP 21

This map shows precincts that unanimously supported or opposed Prop 21. Forty Bay Area precincts unanimously supported the proposition (100% votes yes) and forty-six precincts unanimously opposed (100% votes no). Three of nine counties (Marin, Napa and San Francisco) did not have any precincts with undivided support for or against the proposition and precinct totals unanimously for and against are provided for each county.



PRECINCTS WITH UNANIMOUS VOTES FOR OR AGAINST PROP 21

							Vot	ed 100% YI	S on Prop	21, 40 preci	incts						
Precinct	Precinct Key		AssemD	Congrs	Senate	Registered	Total	Prop 21,	Prop 21,	Prop 21,	Voter	Prop 21,	Prop 21,	In City	Total Parcel	Residential	Commercial
ID	(Incl. Co Code)	CountyName	istrict	District	District	Voters	Votes Cast	Votes No	Votes Yes	Total Votes	Turnout	Percent No	Percent Yes	Boundary	Count	Parcel Count	Parcel Count
9870300	060019870300	Alameda	20	11	10	4	1	0		1 1	25.0	0.0	100.0	Out	4	no data	no data
9475210	060019475210	Alameda	20	9	9	6	1	0		1 1	16.7	0.0	100.0	Out	1	no data	no data
9839000	060019839000	Alameda	20	13	10	5	2	0		2 2	40.0	0.0	100.0	In	322	no data	no data
9431200	060019431200	Alameda	18	13	10	8	2	. 0		1 1	25.0	0.0	100.0	In	4	no data	no data
9492040	060019492040	Alameda	20	9	10	2	2	. 0		2 2	100.0	0.0	100.0	Out	8	no data	no data
9431110	060019431110	Alameda	18	13	10	10	8	0		8 8	80.0	0.0	100.0	In	0	no data	no data
9394100	060019394100	Alameda	16	9	9	3	2	. 0		2 2	66.7	0.0	100.0	Out	1	no data	no data
9684	060139684	Contra Costa	14	10	7	5	2	. 0		2 2	40.0	0.0	100.0	In	9	no data	no data
9677	060139677	Contra Costa	14	10	7	12	6	0		6 6	50.0	0.0	100.0	Out	32	no data	no data
9724	060139724	Contra Costa	11	7	7	4	1	. 0		1 1	25.0	0.0	100.0	In	22	no data	no data
9588	060139588	Contra Costa	15	10	7	4	2	. 0		2 2	50.0	0.0	100.0	Out	12	no data	no data
9585	060139585	Contra Costa	11	7	7	10	4	0		4 4	40.0	0.0	100.0	Out	13	no data	no data
9580	060139580	Contra Costa	11	10	7	5	1	. 0		1 1	20.0	0.0	100.0	Out	13	no data	no data
9714	060139714	Contra Costa	14	10	7	1	1	. 0		1 1	100.0	0.0	100.0	Out	13	no data	no data
9493	060139493	Contra Costa	14	10	7	3	2	. 0	:	2 2	66.7	0.0	100.0	Out	11	no data	no data
9797	060139797	Contra Costa	15	10	7	2	2	. 0		2 2	100.0	0.0	100.0	In	4	no data	no data
9685	060139685	Contra Costa	11	7	7	17	1	. 0		1 1	5.9	0.0	100.0	In	6	no data	no data
3374	060813374	San Mateo	21	14	11	5	5	0		3 3	100.0	0.0	100.0	Out	11	no data	no data
3373	060813373	San Mateo	19	14	8	10	7	0		7 7	70.0	0.0	100.0	Out	8	no data	no data
3711	060813711	San Mateo	21	14	11	3	3	0	:	3 3	100.0	0.0	100.0	Out	7	no data	no data
3540	060813540	San Mateo	19	12	8	14	8	0		8 8	57.1	0.0	100.0	Out	131	no data	no data
3630	060813630	San Mateo	21	12	11	8	2	. 0		2 2	25.0	0.0	100.0	In	7	no data	no data
5988	060855988	Santa Clara	27	15	15	3	3	0	:	3 3	100.0	0.0	100.0	Out	16	0	0
1788	060851788	Santa Clara	28	16	15	2	1	. 0	:	1 1	50.0	0.0	100.0	In	16	1	0
6464	060856464	Santa Clara	28	16	13	1	1	. 0	:	1 1	100.0	0.0	100.0	Out	1	1	0
1570	060851570	Santa Clara	23	16	13	1	1	. 0	:	1 1	100.0	0.0	100.0	In	5	4	0
3728	060853728	Santa Clara	21	15	15	2	1	. 0		1 1	50.0	0.0	100.0	In	7	6	0
2144	060852144	Santa Clara	21	14	11	4	2	. 0	:	2 2	50.0	0.0	100.0	In	52	0	30
5786	060855786	Santa Clara	21	15	15	3	2	. 0		2 2	66.7	0.0	100.0	Out	3	3	0
5886	060855886	Santa Clara	23	16	15	12	6	0		6 6	50.0	0.0	100.0	Out	23	6	0
5881	060855881	Santa Clara	23	16	13	9	4	0		4 4	44.4	0.0	100.0	Out	44	27	4
1459	060851459	Santa Clara	22	16	10	9	1	. 0		1 1	11.1	0.0	100.0	In	11	. 0	0
3736	060853736	Santa Clara	21	14	15	2	2	. 0	:	2 2	100.0	0.0	100.0	Out	1	1	0
6224	060856224	Santa Clara	22	14	13	2	2	. 0		2 2	100.0	0.0	100.0	Out	20	16	1
95965	0609595965	Solano	8	3	5	4	1	. 0		1 1	25.0	0.0	100.0	Out	24	no data	no data
7107	060977107	Sonoma	1	1	2	4	4	. 0	:	3 3	100.0	0.0	100.0	Out	8	7	0
7551	060977551	Sonoma	1	6	2	8	8	0		8 8	100.0	0.0	100.0	Out	98	6	0
7402	060977402	Sonoma	1	1	2	2	2	. 0		2 2	100.0	0.0	100.0	Out	14	1	0
1003	060971003	Sonoma	7	6	3	1	1	. 0	:	1 1	100.0	0.0	100.0	In	2	1	0
3023	060973023	Sonoma	7	6	3	4	4	0	:	2 2	100.0	0.0	100.0	Out	5	3	1

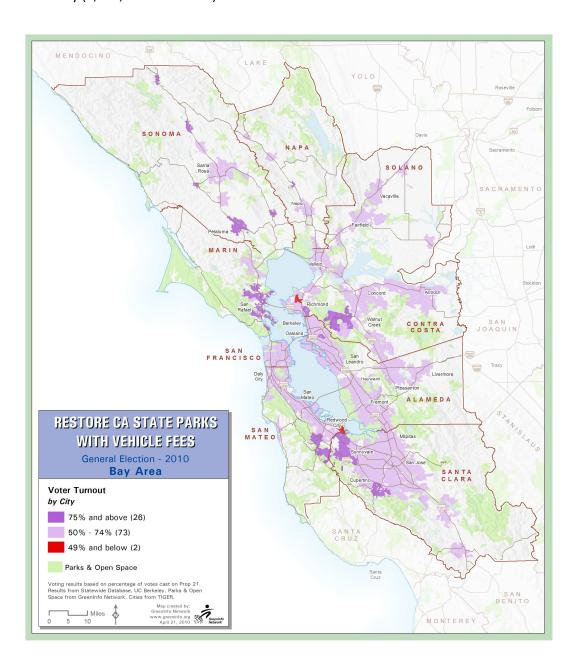
PRECINCTS WITH UNANIMOUS VOTES FOR OR AGAINST PROP 21

Pecker P								Vot	ed 100% N	O on Prop	21, 46 prec	incts						
Method M	Precinct	Precinct Kev		AssemD	Congrs	Senate	Registered	-					Prop 21.	Prop 21.	In City	Total Parcel	Residential	Commercial
9893110 (9001943303) Alameda 20 31 10 1 1 1 1 1 0 0 1 1000 0 00 0t 0 0t	ID	(Incl. Co Code)	CountyName	istrict	District	District	Voters	Votes Cast				Turnout			Boundary	Count	Parcel Count	Parcel Count
9867110 (00019867110 Almenda 18 13 10 6 6 6 6 0 6 6 0 0 6 100.0 100.0 0.0 0.0 0.0 1 0 0 no data no data 933830 (0001934330 Almenda 20 13 10 3 1 1 1 0 0 1 33 3 100.0 100.0 100.0 0.0 0.0 1 12 no data 938910 (000198891010 Almenda 20 13 10 5 3 3 3 0 3 3 100.0 100.0 100.0 0.0 0.0 0.0 1 12 no data no data 988010 (000198891010 Almenda 20 13 10 5 5 3 3 3 0 3 60.0 100.0 100.0 0.0 0.0 0.0 0.0 0 1 9 no data no data 988010 (00019880110 Almenda 20 13 10 5 5 3 3 3 0 3 60.0 100.0 100.0 0.0 0.0 0.0 0 1 9 no data no data 9880110 (00019880110 Almenda 15 10 9 2 2 1 1 0 1 1 0.0 0 100.0 0.0 0.0 0 0 1 122 no data no data 9380110 (00019880110 Almenda 15 10 9 2 2 1 1 0 0 1 1 0.0 0 100.0 0.0 0.0 0 0 1 122 no data no data 9380110 (0001989000 Almenda 18 13 10 9 2 1 1 1 0 0 1 5 0.0 100.0 0.0 0 0 0 1 1 1 0 0 0 0 0 0 0	9819110		•	20			1	. 1	. 1							2	no data	no data
933836 00019433330 Alameds 20 13 10 3 3 1 1 1 0 1 33.3 100.0 100 100 100 100 100 1131 mo data mo data 9389010 0001948100 Alameds 20 13 10 6 6 6 6 0 6 6 100 100 100 100 100 10	9867110	060019867110	Alameda		-		6	6	5 6	() 6	100.0	100.0	0.0	Out	0		
988030 (08001988100 Alameda 20 13 10 6 6 6 6 0 6 100.0 100.0 0.0 Out 4 no data no adar 980310 (08001981073) Alameda 20 13 10 5 3 3 3 0 3 6.0 100.0 100.0 0.0 Out 9 no data no adar 910730 (08001981073) Alameda 18 13 10 9 2 2 1 1 0 1 100.0 100.0 0.0 Out 122 no data no adar 940310 (08001943000 Alameda 18 13 10 0 2 1 1 1 0 0 1 250.0 100.0 0.0 In 5 no data no adar 945800 (08001943000 Alameda 18 13 13 10 2 1 1 1 0 0 1 250.0 100.0 0.0 In 19 no data no adar 945800 (08001943000 Alameda 18 13 13 10 2 1 1 1 0 0 1 250.0 100.0 0.0 In 19 no data no adar 945800 (08001943000 Alameda 18 13 13 10 2 1 1 1 0 0 1 250.0 100.0 0.0 In 19 no data no adar 945800 (08001943000 Alameda 18 13 13 10 2 1 1 1 0 0 1 250.0 100.0 0.0 In 19 no data no adar 945800 (08001943000 Alameda 18 13 13 10 0 4 1 1 1 0 0 1 250.0 100.0 0.0 In 19 no data no adar 945800 (08001943000 Alameda 18 13 10 0 5 5 5 5 0 5 5 0 5 100.0 100.0 0.0 Out 1 1 no data no adar 945800 (08001943000 Alameda 18 13 10 0 5 5 5 5 0 5 5 0 5 100.0 100.0 0.0 Out 1 1 no data no adar 945800 (08001943000 Alameda 18 13 10 0 5 1 1 1 0 0 1 20.0 100.0 0.0 In 11 no data no adar 945800 (08001943000 Alameda 18 13 10 0 5 1 1 1 0 0 1 20.0 100.0 0.0 In 11 no data no adar 945800 (08001943000 Alameda 18 13 10 0 5 1 1 1 0 0 1 20.0 100.0 0.0 In 12 no data no adar 945800 (0801943000 Alameda 18 10 1 0 7 6 6 3 3 3 0 0 3 5.0 0 100.0 0.0 In 12 no data no adar 95800 (0801943000 Alameda 18 10 0 7 1 1 1 1 0 0 1 100.0 100.0 0.0 In 18 no data no adar 95800 (0801943000 Alameda 18 10 0 7 1 1 1 1 0 0 1 100.0 100.0 0.0 In 12 no data no adar 9590 (080194900 Alameda 18 10 0 7 1 1 1 1 0 1 1 0 1 10 0 1 100.0 100.0 0.0	9433630	060019433630	Alameda	20	13	10	3	1	. 1	. () 1	33.3	100.0	0.0	In	131	no data	no data
988010 (0001980310 Alameda 20 13 10 5 3 3 0 0 3 600 1000 0.0 Out 122 no data no add solved the second secon	9819010	060019819010	Alameda	20	13	10	3	3	3	() 3	100.0	100.0	0.0	Out	12	no data	no data
9510730 (90019510730) Alameda 15 10 9 2 2 1 1 0 1 1 1000 1000 0.0 Out 122 modata modat 933040 (2001930300) Alameda 18 13 10 2 1 1 1 0 0 1 200 1000 0.0 In 1 1 modata modat 933050 (9001930300) Alameda 18 13 10 2 1 1 1 0 0 1 200 1000 0.0 In 1 1 modata modat 934600 (900194500) Alameda 18 13 10 2 1 1 1 0 0 1 250 1000 0.0 In 1 1 modata modat 936600 (900194500) Alameda 18 13 10 2 1 1 1 0 0 1 250 1000 0.0 In 1 1 modata modat 936600 (9001946500) Alameda 18 9 9 4 2 2 2 0 2 2 50 1000 1000 0.0 Out 53 modata modat 936600 (9001946500) Alameda 20 11 10 5 5 5 5 0 0 5 1000 1000 0.0 Out 53 modata modat 982300 (9001946500) Alameda 20 11 10 5 5 5 5 0 0 5 1000 1000 0.0 Out 1 1 modata modat 982300 (9001946500) Alameda 20 11 10 5 5 5 5 0 0 5 1000 1000 0.0 In 1 1 modata modat 982300 (9001943000) Alameda 20 13 10 5 5 1 1 1 0 0 1 1 200 1000 0.0 In 1 1 modata modat 982300 (9001943000) Alameda 20 13 10 5 5 1 1 1 0 0 1 1 200 1000 0.0 In 1 1 modata modat 982300 (9001943000) Alameda 16 9 9 8 5 5 2 0 0 2 2 5 00 1000 0.0 In 1 1 modata modat 98300 (901943000) Alameda 16 9 9 8 5 5 2 0 0 2 2 5 00 0 1000 0.0 In 1 1 modata modat 98300 (901943000) Alameda 16 9 9 8 5 5 2 0 0 2 2 5 00 1000 0.0 In 1 1 modata modat 98300 (901943000) Alameda 16 9 9 8 5 5 2 0 0 2 2 5 00 1000 0.0 In 1 1 1 modata modat 98300 (901943000) Alameda 16 9 9 8 5 5 2 0 0 2 2 5 00 1000 0.0 In 1 1 1 modata modat 98300 (901943000) Alameda 16 9 9 8 5 5 2 0 0 2 2 5 0 0 1000 0.0 In 1 1 1 1 1 1 1 1 1 1 1 1 1 1 1 1 1 1	9498100	060019498100	Alameda	20	13	10	6	6	5 6	(ο 6	100.0	100.0	0.0	Out	4	no data	no data
933050 0600193000 Alameda	9880310	060019880310	Alameda	20	13	10	5	3	3	() 3	60.0	100.0	0.0	Out	9	no data	no data
943800 080019436900 Alameda 18 13 10 2 1 1 1 0 1 250 100.0 0.0 In 1 no data no data should shall should be sha	9510730	060019510730	Alameda	15	10	9	2	. 2	. 1	. () 1	100.0	100.0	0.0	Out	122	no data	no data
9545600 060019454800 Alameda 18 13 10 4 1 1 1 0 1 25 0 100.0 0.0 in 19 no data no dat packfastio 060019454800 Alameda 18 9 9 4 2 2 2 0 2 5 50 100.0 0.0 in 19 no data no dat packfastio 06001945300 Alameda 20 11 10 5 5 5 5 0 0 5 100.0 100.0 0.0 in 11 no data no dat packfastio 06001953000 Alameda 20 11 10 5 5 5 5 0 0 5 100.0 100.0 0.0 in 11 no data no dat packfastio 06001953000 Alameda 20 11 10 7 6 3 3 3 0 3 50.0 100.0 0.0 in 11 no data no dat packfastio 06001953000 Alameda 16 9 9 8 5 5 2 0 2 2 62.5 100.0 0.0 in 11 no data no dat packfastio 06001953000 Alameda 16 9 9 8 5 5 2 0 2 2 62.5 100.0 0.0 in 11 no data no dat packfastio 06001953000 Alameda 16 9 9 8 5 5 2 0 0 2 62.5 100.0 0.0 in 11 no data no dat packfastio 06001953000 Alameda 16 9 9 8 5 5 2 0 0 2 62.5 100.0 0.0 in 11 no data no dat packfastio 06001953000 Alameda 16 9 9 8 5 5 2 0 0 2 62.5 100.0 0.0 in 11 no data no dat packfastio 06001953000 Alameda 16 9 9 8 5 5 2 0 0 2 62.5 100.0 0.0 in 12 1 no data no dat packfastio 06001953000 Alameda 16 9 9 8 5 5 2 0 0 2 62.5 100.0 0.0 in 12 1 no data no dat packfastio 06001953000 Alameda 16 9 9 8 5 5 2 0 0 2 62.5 100.0 0.0 in 12 1 no data no dat packfastio 06001953000 Alameda 16 9 9 8 5 2 0 0 1 1 1 1 1 1 1 1 1 1 1 1 1 1 1 1 1	9430410	060019430410	Alameda	18	13	10	7	3	3	() 3	42.9	100.0	0.0	In	5	no data	no data
9464630 60019466480 Alameda 28 9 9 4 2 2 0 2 50.0 100.0 0.	9430500	060019430500	Alameda	18	13	10	2	1	. 1	. () 1	50.0	100.0	0.0	In	1	no data	no data
933900 060019339000 06019336900 06019336900 06019336900 06019336900 06019336900 06019336900 06019336900 06019336900 06019336900 06019336900 06019336900 06019336900 06019336900 06019336900 06019336900 06019336900 0601936900 0601936900 0601936900 0601936900 0601936900 0601936900 0601936900 0601936900 0601936900 0601936900 0601936900 0601936900 0601936900 0601936900 0601936900 0601936900 0601936900 0601936900 060193600 060193	9454800	060019454800	Alameda	18	13	10	4	1	. 1	. () 1	25.0	100.0	0.0	In	19	no data	no data
982300 060013982300 Alameda	9464630	060019464630	Alameda	18	9	9	4	2	. 2	. () 2	50.0	100.0	0.0	Out	53	no data	no data
933600 6601933690 Contra Cotta 14 10 7 6 3 3 3 0 3 50.0 100.0 0.0 lm 42 modata modata 6630 66139528 Contra Cotta 11 10 7 1 1 1 1 0 1 1 100.0 100.0 0.0 lm 13 modata modata 9630 660139528 Contra Cotta 11 10 7 1 1 1 1 1 0 1 1 100.0 100.0 0.0 lm 13 modata modata 9630 660139528 Contra Cotta 15 10 7 1 1 1 1 1 0 1 1 100.0 100.0 0.0 lm 13 modata modata 9630 660139528 Contra Cotta 15 10 7 1 1 1 1 1 0 1 1 100.0 100.0 0.0 lm 13 modata modata 9630 660139528 Contra Cotta 15 10 7 1 1 1 1 1 0 1 1 100.0 100.0 0.0 lm 21 modata modata 9630 660139528 Contra Cotta 15 10 7 1 1 1 1 1 0 1 1 100.0 100.0 0.0 lm 21 modata modata 9630 660139528 Contra Cotta 15 10 7 6 4 4 4 0 4 66.7 100.0 0.0 lm 25 modata modata modata 9630 66013951 Contra Cotta 15 10 7 7 5 5 5 0 5 5 71.4 100.0 0.0 lm 55 modata modata modata 9630 660139807 Contra Cotta 15 10 7 7 7 5 5 5 0 5 71.4 100.0 0.0 lm 3 modata modata modata 9752 660139807 Contra Cotta 11 7 7 7 2 2 2 2 2 0 2 100.0 100.0 100.0 0.0 lm 3 modata modata 9752 66013952 Contra Cotta 11 1 7 7 7 2 2 2 2 2 0 2 100.0 100.0 100.0 0.0 lm 3 modata modata 9752 66013952 Contra Cotta 11 1 7 7 7 4 4 2 0 0 2 100.0 100.0 0.0 lm 13 modata modata 9754 66013962 Contra Cotta 15 10 7 4 4 4 2 0 0 2 100.0 100.0 0.0 lm 13 modata modata 9754 66013962 Contra Cotta 15 10 7 7 4 7 5 2 2 2 2 0 0 2 100.0 100.0 0.0 lm 14 9 modata modata 9754 660139622 Contra Cotta 15 10 7 7 4 3 3 3 3 0 3 100.0 100.0 0.0 lm 14 9 modata modata 9754 660139622 Contra Cotta 15 10 7 7 4 3 3 2 0 2 7 75.0 100.0 0.0 lm 14 9 modata modata 9754 660139622 Contra Cotta 14 10 7 7 2 2 2 2 2 0 0 2 100.0 100.0 0.0 lm 14 9 modata modata 9754 660139622 Contra Cotta 14 10 7 7 2 2 2 2 2 0 0 2 100.0 100.0 0.0 lm 14 9 modata modata 9754 660139622 Contra Cotta 14 10 7 7 2 2 2 2 2 0 0 2 100.0 100.0 0.0 lm 14 9 modata modata 9754 660139628 Contra Cotta 14 10 7 7 2 2 2 2 2 0 0 2 100.0 100.0 0.0 lm 14 9 modata modata 9754 660139628 Contra Cotta 14 10 7 7 4 8 3 2 0 2 2 75.0 100.0 100.0 0.0 lm 14 9 modata modata 1954 660139628 Contra Cotta 14 10 7 7 2 2 2 2 2 0 2 2 100.0 100.0 0.0	9535000	060019535000	Alameda	20	11	10	5	5	5 5	(5	100.0	100.0	0.0	Out	1	no data	no data
9630 (96139528 Contra Costa 14 10 7 6 3 3 3 0 3 50.0 100.0 0.0 out 2 no data no dat 9699 (96139699 Contra Costa 15 10 7 1 1 1 1 0 1 1 00 1 100.0 100.0 0.0 out 21 no data no dat 9699 (96139699 Contra Costa 15 10 7 6 4 4 0 0 4 66.7 100.0 100.0 0.0 out 21 no data no dat 9728 (96139518 Contra Costa 15 10 7 6 4 4 0 0 4 66.7 100.0 0.0 out 55 no data no dat 9758 (96139518 Contra Costa 15 10 7 6 4 4 0 0 4 66.7 100.0 0.0 out 55 no data no dat 9758 (96139518 Contra Costa 15 10 7 7 7 2 2 2 2 0 0 2 100.0 100.0 0.0 out 5 no data no dat 9759 (96139518 Contra Costa 11 7 7 7 2 2 2 2 2 0 0 2 100.0 100.0 0.0 out 5 no data no dat 9759 (96139518 Contra Costa 11 7 7 7 5 5 5 0 5 71.4 100.0 0.0 out 4 no data no dat 9759 (9613952 Contra Costa 11 7 7 7 2 2 2 2 2 0 0 2 100.0 100.0 0.0 out 4 no data no dat 9759 (9613952 Contra Costa 11 7 7 7 2 2 2 2 2 0 0 2 100.0 100.0 0.0 out 1 1 no data no dat 9759 (9613952 Contra Costa 11 7 7 7 2 2 2 2 2 0 0 2 100.0 100.0 0.0 out 1 1 no data no dat 9759 (9613952 Contra Costa 11 7 7 7 4 4 4 2 0 0 2 100.0 100.0 0.0 out 1 1 no data no dat 9759 (9613955 Contra Costa 15 10 7 7 4 4 4 2 0 0 2 100.0 100.0 0.0 out 1 1 no data no dat 9759 (9613955 Contra Costa 15 10 7 7 4 4 3 2 0 0 2 100.0 100.0 0.0 out 1 1 no data no dat 9759 (9613952 Contra Costa 11 1 7 7 7 4 3 3 2 0 0 2 100.0 100.0 0.0 out 1 1 no data no dat 9759 (9613952 Contra Costa 11 1 7 7 7 4 3 3 2 0 0 2 100.0 100.0 0.0 out 1 1 no data no dat 9759 (9613952 Contra Costa 11 1 7 7 7 4 3 3 2 0 0 2 100.0 100.0 0.0 out 1 1 no data no dat 9759 (9613952 Contra Costa 11 1 7 7 7 4 3 3 2 0 0 2 100.0 100.0 0.0 out 1 1 no data no dat 9759 (9613952 Contra Costa 11 1 7 7 7 4 3 3 2 0 0 2 100.0 100.0 0.0 out 1 1 no data no dat 9759 (9613952 Contra Costa 11 1 7 7 7 4 3 3 2 0 0 2 100.0 100.0 0.0 out 1 1 no data no dat 9759 (9613952 Contra Costa 11 1 7 7 7 4 3 3 3 3 3 0 0 3 100.0 100.0 0.0 out 1 1 no data no dat 9759 (9613952 Contra Costa 11 1 7 7 7 4 3 3 2 0 0 2 100.0 100.0 0.0 out 1 1 no data no dat 9759 (9613958 Contra Costa 11 1 7 7 7 4 2 2 2 2 0 0 2 100.0 100.0 0.0 ou	9823020	060019823020	Alameda	20	13	10	5	1	. 1	. () 1	20.0	100.0	0.0	In	11	no data	no data
9528 060139528 Contra Costa 11 10 7 3 3 3 3 0 3 100.0 100.0 0.0 m 21 mo data mo dat mo dat	9336920	060019336920	Alameda	16	9	9	8	5	2	. () 2	62.5	100.0	0.0	In	42	no data	no data
9699 0601399728 Contra Costa 15 10 7 3 3 3 0 3 100.0 100.0 0.0 ln 21 no data no dat no dat 10 10 10 10 10 10 10 1	9630	060139630	Contra Costa	14	10	7	6	3	3	() 3	50.0	100.0	0.0	Out	2	no data	no data
9728 060139728 Contra Costa 11 10 7 1 1 1 1 0 1 100.0 100.0 0.	9528	060139528	Contra Costa	11	10	7	1	. 1	. 1	. () 1	100.0	100.0	0.0	In	18	no data	no data
9511 060139515 Contra Costa 15 10 7 6 4 4 0 0 4 66.7 100.0 0.0 0 0 55 no data no dat no dat 9755 060139755 Contra Costa 11 7 7 2 2 2 2 0 2 100.0 100.0 0.0 0 0 0 0 0 0 0	9699	060139699	Contra Costa	15	10	7	3	3	3	() 3	100.0	100.0	0.0	In	21	no data	no data
975 06013975 Contra Costa 11 7 7 2 2 2 2 0 2 100.0 100.0 0.0 0ut 5 no data no data no data 10 07 7 7 7 2 2 2 2 0 2 100.0 100.0 0.0 0ut 4 no data no data 10 07 7 7 7 7 2 2 2 2 0 2 100.0 100.0 0.0 0ut 4 no data no data 10 00 00 00 00 00 00 0	9728	060139728	Contra Costa	11	10	7	1	. 1	. 1	. () 1	100.0	100.0	0.0	Out	21	no data	no data
9807 060139972 Contra Costa 15 10 7 7 5 5 0 5 71.4 100.0 0.0 Out 4 no data no data 9752 060139752 Contra Costa 11 7 7 2 2 2 2 0 2 100.0 100.0 0.0 Out 1 1 no data no data 19555 060139755 Contra Costa 14 10 7 3 3 3 3 0 3 100.0 100.0 0.0 Out 1 1 no data no data 19555 060139755 Contra Costa 15 10 7 4 4 2 0 2 100.0 100.0 0.0 Out 1 no data no data 10 10 1 10 1 10 1 1 1	9511	060139511	Contra Costa	15	10	7	6	4	4	() 4	66.7	100.0	0.0	Out	55	no data	no data
9752 060139752 Contra Costa 11 7 7 2 2 2 0 2 100.0 100.0 0.0 ln 3 no data no data no data 9771 060139771 Contra Costa 14 10 7 3 3 3 3 0 3 100.0 100.0 0.0 Out 11 no data no data 9622 060139555 Contra Costa 15 10 7 4 4 2 0 2 100.0 100.0 0.0 Out 14 no data no data 9622 060139522 Contra Costa 11 7 7 4 3 2 0 2 75.0 100.0 0.0 Out 149 no data no data 100.0 100.0 0.0 Out 149 no data no data 100.0 100.0 0.0 Out 149 no data no data 100.0 100.0 0.0 Out 149 no data no data 100.0 100.0 0.0 Out 149 no data no data 100.0 100.0 0.0 Out 149 no data no data 100.0 100.0 0.0 Out 149 no data no data 100.0 100.0 0.0 Out 149 no data no data 100.0 100.0 0.0 Out 149 no data no data 100.0 100.0 0.0 Out 149 no data no data 100.0 100.0 0.0 Out 149 no data no data 100.0 100.0 0.0 Out 149 no data no data 100.0 100.0 0.0 Out 149 no data no data 100.0 100.0 0.0 Out 149 no data no data 100.0 100.0 0.0 Out 149 no data no data 100.0 100.0 0.0 Out 149 no data no data 100.0 100.0 0.0 Out 149 no data no data 100.0 100.0 0.0 Out 150 0.0	9755	060139755	Contra Costa	11	7	7	2	. 2	. 2	. () 2	100.0	100.0	0.0	Out	5		
9771 060139771 Contra Costa 14 10 7 3 3 3 3 0 3 100.0 100.0 0.0 0ut 11 no data no dat 9555 060139555 Contra Costa 15 10 7 4 4 4 2 0 0 2 100.0 100.0 0.0 0ut 11 no data no dat 9622 060139525 Contra Costa 11 7 7 7 4 3 2 2 0 2 75.0 100.0 0.0 0ut 149 no data no dat 9734 060139734 Contra Costa 11 1 7 7 7 4 3 3 3 2 0 2 0 2 75.0 100.0 0.0 0ut 149 no data no dat 9734 060139734 Contra Costa 14 10 7 7 2 2 2 2 2 2 0 2 2 100.0 100.0 0.0 0ut 13 1 no data no dat 9734 060139734 Contra Costa 14 10 7 7 2 2 2 2 2 2 0 2 2 100.0 100.0 0.0 0ut 13 1 1 1 1 3 3 1 1 1 1 1 3 3 1 1 1 1 1	9807	060139807	Contra Costa	15	10	7	7	5	5 5	() 5	71.4	100.0	0.0	Out	4	no data	no data
9555 060139555 Contra Costa 15 10 7 4 4 2 0 2 100.0 100.0 0.0 Out 1 1 no data no data 9622 060139522 Contra Costa 11 7 7 4 3 2 0 2 75.0 100.0 0.0 Out 149 no data no data no data 14 10 7 2 2 2 2 2 0 2 100.0 100.0 0.0 Out 149 no data no data 19734 060139734 Contra Costa 14 10 7 2 2 2 2 2 0 2 100.0 100.0 0.0 Out 1 1 no data no data 1936 060853988 Santa Clara 28 15 15 4 3 3 3 0 3 75.0 100.0 0.0 Out 3 1 1 1 3 3 3 3 0 3 100.0 100.0 0.0 Out 1 1 1 3 3 3 3 0 3 100.0 100.0 0.0 Out 1 1 1 3 3 3 3 3 3 3	9752	060139752	Contra Costa	11	7	7	2	. 2	. 2	. () 2	100.0	100.0	0.0	In	3	no data	no data
9622 060139622 Contra Costa 11 7 7 7 4 3 2 0 0 2 75.0 100.0 0.0 Out 149 no data no dat 9734 060139734 Contra Costa 14 10 7 2 2 2 2 0 0 2 100.0 100.0 0.0 In 1 no data no dat 3988 060853988 Santa Clara 28 15 15 4 3 3 3 0 3 75.0 100.0 0.0 Out 3 1 1 1 3 3 3 1 1 1 1 1 1 1 1 1 1 1 1	9771	060139771	Contra Costa	14	10	7	3	3	3	() 3	100.0	100.0	0.0	Out	11	no data	no data
9622 060139622 Contra Costa 11 7 7 4 3 2 0 2 75.0 100.0 0.0 Out 149 no data no dat 9734 060139734 Contra Costa 14 10 7 2 2 2 2 0 0 2 100.0 100.0 0.0 ln 1 no data no dat 9734 060853988 Santa Clara 28 15 15 4 3 3 3 0 3 75.0 100.0 0.0 Out 3 1 1 1 1 1 1 1 1 1 1 1 1 1 1 1 1 1 1	9555	060139555	Contra Costa	15	10	7	4	. 4	. 2	. () 2	100.0	100.0	0.0	Out	1	no data	no data
9734 060139734 Contra Costa 14 10 7 2 2 2 2 0 2 100.0 100.0 0.0 In 1 no data no dat 3988 060853988 Santa Clara 28 15 15 4 3 3 3 0 3 75.0 100.0 0.0 Out 3 1 1 1 3 1 1 1 1 1 1 1 1 1 1 1 1 1 1					-	7	4	. 3	3 2	. () 2	75.0	100.0			149		
3988 060853988 Santa Clara 28 15 15 4 3 3 3 0 3 75.0 100.0 0.0 Out 3 1 1 1 1 1 1 1 1 1			Contra Costa	14	10	7	2	. 2	. 2	. () 2	100.0	100.0			1		
6411 060856411 Santa Clara 20 16 13 3 3 3 2 0 2 100.0 100.0 0.0 Out 8 2 2 548 060855458 Santa Clara 23 16 15 9 2 2 0 2 22.2 100.0 0.0 Out 5 3 3 3 3 9 060855458 Santa Clara 21 15 15 1 1 1 1 0 1 100.0 100.0 0.0 Out 5 3 3 9 9 060854727 Santa Clara 24 14 15 2 2 2 1 0 1 0 1 100.0 100.0 0.0 Out 2 2 2 1 1 0 0 1 100.0 100.0 0.0 Out 5 2 2 2 1 1 0 0 1 100.0 100.0 0.0 Out 5 2 2 2 1 1 0 0 1 100.0 100.0 0.0 Out 5 2 2 2 1 1 0 0 1 100.0 100.0 0.0 Out 5 2 2 2 1 1 0 0 1 100.0 100.0 0.0 Out 5 2 2 2 1 1 0 0 1 100.0 100.0 0.0 Out 5 2 2 2 1 1 0 0 1 100.0 100.0 0.0 Out 5 2 2 2 1 1 0 0 1 100.0 100.0 0.0 Out 5 2 2 2 1 1 0 0 1 100.0 100.0 0.0 Out 5 2 2 2 1 1 0 0 1 100.0 100.0 0.0 Out 5 2 2 2 1 1 0 0 1 100.0 100.0 0.0 Out 5 2 2 2 1 1 0 0 1 100.0 100.0 0.0 Out 5 2 2 2 1 1 0 0 1 100.0 100.0 0.0 Out 5 2 2 2 1 1 0 0 1 100.0 100.0 0.0 Out 5 2 2 2 1 1 0 0 1 100.0 100.0 0.0 Out 5 2 2 2 1 1 0 0 1 100.0 100.0 0.0 Out 5 2 2 2 1 1 0 0 1 100.0 100.0 0.0 Out 5 2 2 2 1 1 0 0 1 100.0 100.0 0.0 Out 5 2 2 2 1 1 0 0 1 1 20.0 100.0 0.0 Out 5 2 2 2 1 1 0 0 1 1 20.0 100.0 0.0 Out 5 2 2 2 1 1 0 0 1 1 20.0 100.0 0.0 Out 5 2 2 2 1 1 0 0 1 1 20.0 100.0 0.0 Out 5 2 2 1 1 0 0 1 1 20.0 100.0 0.0 Out 5 2 2 2 1 1 0 0 1 1 20.0 100.0 0.0 Out 5 2 2 2 2 2 2 2 2 2 2 2 2 2 2 2 2 2 2	3988	060853988	Santa Clara	28	15	15	4	3	3	() 3	75.0	100.0	0.0	Out	3	1	. 0
6411 060856411 Santa Clara 20 16 13 3 3 3 2 0 2 100.0 100.0 0.0 Out 8 2 2 548 060855458 Santa Clara 23 16 15 9 2 2 0 2 22.2 100.0 0.0 Out 5 3 3 3 3 9 060855458 Santa Clara 21 15 15 1 1 1 1 0 1 100.0 100.0 0.0 Out 5 3 3 9 9 060854727 Santa Clara 24 14 15 2 2 2 1 0 1 0 1 100.0 100.0 0.0 Out 2 2 2 1 1 0 0 1 100.0 100.0 0.0 Out 5 2 2 2 1 1 0 0 1 100.0 100.0 0.0 Out 5 2 2 2 1 1 0 0 1 100.0 100.0 0.0 Out 5 2 2 2 1 1 0 0 1 100.0 100.0 0.0 Out 5 2 2 2 1 1 0 0 1 100.0 100.0 0.0 Out 5 2 2 2 1 1 0 0 1 100.0 100.0 0.0 Out 5 2 2 2 1 1 0 0 1 100.0 100.0 0.0 Out 5 2 2 2 1 1 0 0 1 100.0 100.0 0.0 Out 5 2 2 2 1 1 0 0 1 100.0 100.0 0.0 Out 5 2 2 2 1 1 0 0 1 100.0 100.0 0.0 Out 5 2 2 2 1 1 0 0 1 100.0 100.0 0.0 Out 5 2 2 2 1 1 0 0 1 100.0 100.0 0.0 Out 5 2 2 2 1 1 0 0 1 100.0 100.0 0.0 Out 5 2 2 2 1 1 0 0 1 100.0 100.0 0.0 Out 5 2 2 2 1 1 0 0 1 100.0 100.0 0.0 Out 5 2 2 2 1 1 0 0 1 100.0 100.0 0.0 Out 5 2 2 2 1 1 0 0 1 100.0 100.0 0.0 Out 5 2 2 2 1 1 0 0 1 100.0 100.0 0.0 Out 5 2 2 2 1 1 0 0 1 1 20.0 100.0 0.0 Out 5 2 2 2 1 1 0 0 1 1 20.0 100.0 0.0 Out 5 2 2 2 1 1 0 0 1 1 20.0 100.0 0.0 Out 5 2 2 2 1 1 0 0 1 1 20.0 100.0 0.0 Out 5 2 2 1 1 0 0 1 1 20.0 100.0 0.0 Out 5 2 2 2 1 1 0 0 1 1 20.0 100.0 0.0 Out 5 2 2 2 2 2 2 2 2 2 2 2 2 2 2 2 2 2 2					-		3	3	3	() 3							
5458 060855458 Santa Clara 23 16 15 9 2 2 0 2 22.2 100.0 0.0 Out 5 3 3789 060853789 Santa Clara 21 15 15 1 1 1 0 1 100.0 100.0 0.0 Out 2 2 2 4727 060854727 Santa Clara 24 14 15 2 2 1 0 1 100.0 100.0 0.0 In 1 1 6401 060854727 Santa Clara 24 15 10 2 2 1 0 1 100.0 100.0 0.0 In 1 1 6401 060854727 Santa Clara 24 15 15 5 1 1 0 1 100.0 0.0 In 267 263 1708 060851708 Santa Clara 23 16 13 <th< td=""><td></td><td></td><td></td><td></td><td>-</td><td></td><td>3</td><td>3</td><td>3 2</td><td>. (</td><td>) 2</td><td>100.0</td><td></td><td></td><td></td><td></td><td></td><td></td></th<>					-		3	3	3 2	. () 2	100.0						
4727 060854727 Santa Clara 24 14 15 2 2 1 0 1 100.0 100.0 0.0 In 1 1 1 6401 060856401 Santa Clara 24 15 10 2 2 1 0 1 100.0 100.0 0.0 Out 5 2 3847 060853847 Santa Clara 24 15 15 5 1 1 0 1 20.0 100.0 0.0 In 267 263 1708 060853708 Santa Clara 23 16 13 7 4 2 0 2 57.1 100.0 0.0 In 29 no data 94949 060959315 Solano 8 10 5 8 3 2 0 2 37.5 100.0 0.0 In 29 no data 94949 0609594949 Solano 8 10 2				-			g	2	. 2	. () 2	22.2	100.0			5	3	0
4727 060854727 Santa Clara 24 14 15 2 2 1 0 1 100.0 100.0 0.0 In 1 1 1 6401 060856401 Santa Clara 24 15 10 2 2 1 0 1 100.0 100.0 0.0 Out 5 2 3847 060853847 Santa Clara 24 15 15 5 1 1 0 1 20.0 100.0 0.0 In 267 263 1708 060853708 Santa Clara 23 16 13 7 4 2 0 2 57.1 100.0 0.0 In 29 no data 94949 060959315 Solano 8 10 5 8 3 2 0 2 37.5 100.0 0.0 In 29 no data 94949 0609594949 Solano 8 10 2	3789	060853789	Santa Clara	21	15	15	1	. 1	. 1	. () 1	100.0	100.0	0.0	Out	2	2	. 0
3847 060853847 Santa Clara 24 15 15 5 1 1 0 1 20.0 100.0 0.0 In 267 263 1708 060851708 Santa Clara 23 16 13 7 4 2 0 2 57.1 100.0 0.0 In 37 4 93315 0609593315 Solano 8 10 5 45 13 11 0 11 28.9 100.0 0.0 In 29 no data no data 94949 0609594949 Solano 8 10 5 8 3 2 0 2 37.5 100.0 0.0 Out 19 no data no data 94938 0609594949 Solano 8 10 2 6 5 5 0 5 83.3 100.0 0.0 Out 1 no data no data no data no data no data	4727	060854727	Santa Clara	24	14		2	. 2	. 1	. () 1	100.0	100.0	0.0	In	1	1	. 0
1708 060851708 Santa Clara 23 16 13 7 4 2 0 2 57.1 100.0 0.0 In 37 4 93315 0609593315 Solano 8 10 5 45 13 11 0 11 28.9 100.0 0.0 In 29 no data no dat 94949 0609594949 Solano 8 10 5 8 3 2 0 2 37.5 100.0 0.0 Out 19 no data no data 94949 0609594949 Solano 8 10 2 6 5 5 0 5 83.3 100.0 0.0 Out 19 no data n	6401	060856401	Santa Clara	24	15	10	2	. 2	. 1	. () 1	100.0	100.0	0.0	Out	5	2	. 0
93315 0609593315 Solano 8 10 5 45 13 11 0 11 28.9 100.0 0.0 ln 29 no data no dat 94949 0609594949 Solano 8 10 5 8 3 2 0 2 37.5 100.0 0.0 Out 19 no data no dat 95969 0609595969 Solano 8 10 2 6 5 5 0 5 0 5 83.3 100.0 0.0 Out 3 no data no dat 94938 0609594938 Solano 7 7 5 5 3 2 1 0 1 0 1 66.7 100.0 0.0 Out 1 no data no dat 92907 0609592907 Solano 7 7 2 2 2 2 2 0 2 100.0 100.0 0.0 Out 28 no data no dat 92907 06097124 Sonoma 7 6 2 2 1 1 1 0 1 50.0 100.0 0.0 Out 28 no data no dat 94938 06097124 Sonoma 1 1 2 3 3 3 5 0 5 100.0 100.0 0.0 Out 27 7 7 1 1 1 1 1 1 1 1 1 1 1 1 1 1 1 1	3847	060853847	Santa Clara	24	15	15	5	1	. 1	. () 1	20.0	100.0	0.0	In	267	263	0
94949 0609594949 Solano 8 10 5 8 3 2 0 2 37.5 100.0 0.0 Out 19 no data no dat 95969 0609595969 Solano 8 10 2 6 5 5 0 5 83.3 100.0 0.0 Out 3 no data no dat 94938 0609594938 Solano 7 7 5 3 2 2 1 0 1 66.7 100.0 0.0 Out 1 no data no dat 92907 0609592907 Solano 7 7 2 2 2 2 2 2 0 2 100.0 100.0 0.0 Out 28 no data no dat 7124 06097124 Sonoma 7 6 2 2 1 1 1 0 1 50.0 100.0 0.0 Out 10 8 7425 060977425 Sonoma 1 1 2 3 3 3 5 0 5 100.0 100.0 0.0 Out 27 7 7 1 1 1 1 1 1 1 1 1 1 1 1 1 1 1 1	1708	060851708	Santa Clara	23	16	13	7	4	. 2	. () 2	57.1	100.0	0.0	In	37	4	. 8
94949 0609594949 Solano 8 10 5 8 3 2 0 2 37.5 100.0 0.0 Out 19 no data no dat 95969 0609595969 Solano 8 10 2 6 5 5 0 5 0 5 83.3 100.0 0.0 Out 3 no data no dat 94938 0609594938 Solano 7 7 5 5 3 2 1 0 0 1 66.7 100.0 0.0 Out 1 no data no dat 92907 0609592907 Solano 7 7 2 2 2 2 2 0 2 100.0 100.0 0.0 Out 28 no data no dat 7124 06097124 Sonoma 7 6 2 2 1 1 1 0 1 50.0 100.0 0.0 Out 10 8 7425 06097425 Sonoma 1 1 2 3 3 3 5 0 5 100.0 100.0 0.0 Out 27 7 7 1 1 1 1 1 1 1 1 1 1 1 1 1 1 1 1				-	-		45	13	11	. (no data
95969 0609595969 Solano 8 10 2 6 5 5 0 5 83.3 100.0 0.0 Out 3 no data no dat 94938 0609594938 Solano 7 7 5 3 2 1 0 1 66.7 100.0 0.0 Out 1 no data no dat 92907 0609592907 Solano 7 7 2 2 2 2 2 0 2 100.0 100.0 0.0 Out 28 no data no dat 7124 060977124 Sonoma 7 6 2 2 1 1 1 0 1 50.0 100.0 0.0 Out 10 8 7425 060977425 Sonoma 1 1 2 3 3 3 5 0 5 100.0 100.0 0.0 Out 27 7 7 104054 06097425 Sonoma 1 6 3 2 2 2 2 0 2 0 2 100.0 100.0 0.0 Out 27 7 3 100.0 100.0 0.0 Out 7 3 3 10.0 06097425 Sonoma 1 1 6 3 2 2 2 2 0 0 2 100.0 100.0 0.0 Out 7 7 3 100.0 Out 7 7 3 100.0 0.0 Out 7 7 0 0.0 Out 7 7 0 0.0 Out 7 0.0 Out			Solano	8	10	5	8	3	3 2	. () 2	37.5	100.0	0.0	Out			
94938 0609594938 Solano 7 7 7 5 3 2 1 0 1 66.7 100.0 0.0 Out 1 no data no dat 92907 0609592907 Solano 7 7 2 2 2 2 2 0 2 100.0 100.0 0.0 Out 28 no data no dat 7124 060977124 Sonoma 7 6 2 2 1 1 1 0 1 50.0 100.0 0.0 Out 28 no data no dat 7425 06097425 Sonoma 1 1 2 3 3 3 5 0 5 100.0 100.0 0.0 Out 27 7 7 4054 060974054 Sonoma 1 6 3 2 2 2 2 2 0 2 100.0 100.0 0.0 Out 27 7 3 100.0 100.0 0.0 Out 27 7 3 100.0 100.0 100.0 0.0 Out 27 100.0 100.0 100.0 Out 27 100.0 100.0 I00.0 Out 27 100.0 100.0 I00.0 Out 27 100.0 100.0 I00.0 Out 27 100.0 I00.0 I00.	95969	0609595969	Solano	8	10	2	6	5 5	5 5	() 5	83.3	100.0	0.0	Out	3		
7124 060977124 Sonoma 7 6 2 2 1 1 0 1 50.0 100.0 0.0 Out 10 8 7425 060977425 Sonoma 1 1 2 3 3 5 0 5 100.0 100.0 0.0 Out 27 7 4054 060974054 Sonoma 1 6 3 2 2 2 0 2 100.0 100.0 0.0 Out 7 3 7213 060977213 Sonoma 6 6 3 4 4 4 0 4 100.0 100.0 0.0 Out 7 3 7521 060977521 Sonoma 7 6 3 1 1 1 0 1 100.0 100.0 0.0 Out 22 18				7				2	. 1	. () 1							
7124 060977124 Sonoma 7 6 2 2 1 1 0 1 50.0 100.0 0.0 Out 10 8 7425 060977425 Sonoma 1 1 2 3 3 5 0 5 100.0 100.0 0.0 Out 27 7 0 4054 060974054 Sonoma 1 6 3 2 2 2 0 2 100.0 100.0 0.0 Out 7 3 0 7213 060977213 Sonoma 6 6 3 4 4 4 0 4 100.0 100.0 0.0 Out 7 3 3 7521 060977521 Sonoma 7 6 3 1 1 1 0 1 100.0 100.0 0.0 Out 22 18						2	2	. 2	2							28		
7425 060977425 Sonoma 1 1 2 3 3 5 0 5 100.0 100.0 0.0 Out 27 7 0 4054 060974054 Sonoma 1 6 3 2 2 2 0 2 100.0 100.0 0.0 Out 7 3 7213 060977213 Sonoma 6 6 3 4 4 4 0 4 100.0 100.0 0.0 Out 3 3 7521 060977521 Sonoma 7 6 3 1 1 1 0 1 100.0 100.0 0.0 Out 22 18	7124	060977124	Sonoma	7	6	2	2	1	. 1	. () 1	50.0	100.0	0.0	Out	10	8	
4054 060974054 Sonoma 1 6 3 2 2 2 0 2 100.0 100.0 0.0 Out 7 3 0 7213 060977213 Sonoma 6 6 3 4 4 4 0 4 100.0 100.0 0.0 Out 3 3 7521 060977521 Sonoma 7 6 3 1 1 1 0 1 100.0 100.0 0.0 Out 22 18				1				3	5	() 5	1						
7213 060977213 Sonoma 6 6 6 3 4 4 4 0 4 100.0 100.0 0.0 Out 3 3 3 7521 060977521 Sonoma 7 6 3 1 1 1 1 0 1 100.0 100.0 0.0 Out 22 18	_						2		_									_
7521 060977521 Sonoma 7 6 3 1 1 1 0 1 100.0 100.0 Out 22 18							4	4	. 4	1) 4							
					-			. 1	. 1									
3014 060973014 Sonoma 7 6 2 3 2 2 0 2 66.7 100.0 0.0 Out 10 7	3014	060973014	Sonoma	7	-			_	_							10		

REPORTS BY CITY

VOTER TURNOUT BY CITY

This map shows voter turnout rate for the 2010 General Election by city. Voter turnout is calculated as the percentage of registered voters who actually cast a ballot on Election Day. Low turnout (<or= 50%) is highlighted in red (East Palo Alto and San Pablo); 2% of all incorporated cities. High turnout (>or= 75%) is highlighted in dark purple; 26% of all incorporated cities. The average voter turnout for all cities was 68% and overall the Bay Area had high voter turnout; with 65% of all registered voters casting a vote on Election Day (2,322,555 total votes).



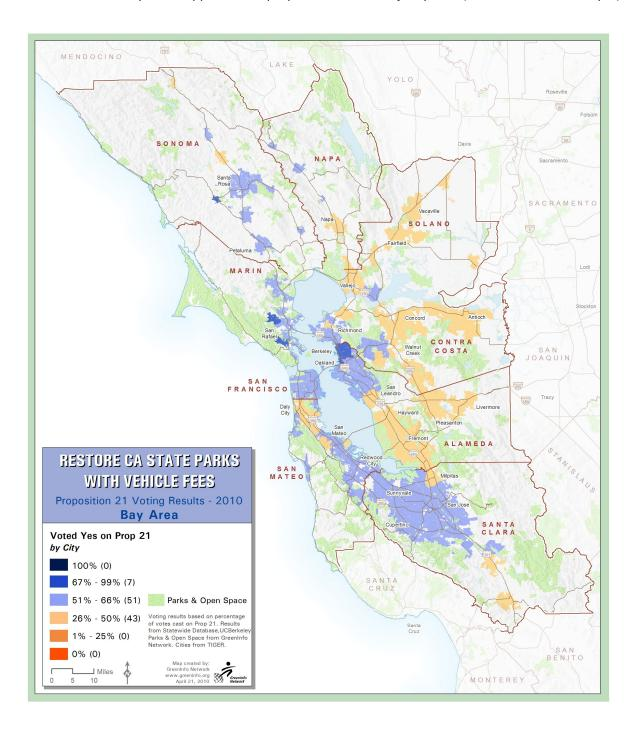
VOTER TURNOUT BY CITY

				Тор (Cities by hig	hest Voter T	urnout, all	voted mor	e than 50%	for Prop 2	21				
	Population Population Precinct Registered Total Votes Prop 21, Prop 21, Prop 21, Voter Prop 21, Prop 2														
City Name	County Name	2000	2009	Count	Voters	Cast	Votes No	VotesYes	Total Votes	Turnout	Percent No	Percent Yes	Count	Parcel Count	Parcel Count
Belvedere	Marin	2125	2158	2	1546	1250	505	682	1187	80.9	42.5	57.5	970	889	9
Belvedere Marin 2125 2158 2 1546 1250 505 682 1187 80.9 42.5 57.5 970 889 Sebastopol Sonoma 7774 7734 5 4720 3786 1053 2625 3678 80.2 28.6 71.4 3055 2617															150
ebastopol Sonoma 7774 7734 5 4720 3786 1053 2625 3678 80.2 28.6 71.4 3055 2617 15															no data
Monte Sereno	Santa Clara	3483	3619	6	2395	1900	797	1021	1818	79.3	43.8	56.2	1261	1191	0
Fairfax	Marin	7319	7434	6	5327	4217	938	3059	3997	79.2	23.5	76.5	3232	2938	113
Sonoma	Sonoma	9128	9970	6	6494	5127	1946	3000	4946	78.9	39.3	60.7	4912	4337	268
Orinda	Contra Costa	17599	17669	13	12965	10215	4424	5399	9823	78.8	45.0	55.0	7222	no data	no data
Healdsburg	Sonoma	10722	11782	4	5977	4707	1918	2649	4567	78.8	42.0	58.0	4841	4225	159
San Anselmo	Marin	12378	12644	8	8411	6622	1696	4588	6284	78.7	27.0	73.0	4874	4537	190
Los Altos	Santa Clara	27693	28458	26	18884	14808	6136	8157	14293	78.4	42.9	57.1	10439	9727	313

				Top Citio	es by lowest	Voter Turn	out, all but	one voted	less than 50	0% for Pro	p 21				
Population Population Precinct Registered Total Votes Prop 21, Prop 21, Voter Prop 21, Prop 21, Total Parcel Residential Commercial															
City Name	County Name	2000	2009	Count	Voters	Cast	Votes No	VotesYes	Total Votes	Turnout	Percent No	Percent Yes	Count	Parcel Count	Parcel Count
East Palo Alto	San Mateo	29506	33174	7	7687	3521	1626	1698	3324	45.8	48.9	51.1	4576	no data	no data
East Palo Alto San Mateo 29506 33174 7 7687 3521 1626 1698 3324 45.8 48.9 51.1 4576 no data San Pablo Contra Costa 30215 31808 7 8310 4113 2093 1825 3918 49.5 53.4 46.6 6719 no data															no data
Hayward	Alameda	140030	150878	77	54789	28730	14149	13368	27517	52.4	51.4	48.6	31907	no data	no data
Pittsburg	Contra Costa	56769	63771	30	25111	13486	7490	5406	12896	53.7	58.1	41.9	18152	no data	no data
Daly City	San Mateo	103621	107099	35	36042	19394	9424	8868	18292	53.8	51.5	48.5	21230	no data	no data
Oakley	Contra Costa	25619	34468	19	16296	8835	5580	2959	8539	54.2	65.3	34.7	11846	no data	no data
Union City	Alameda	66869	73977	33	30837	16750	8540	7332	15872	54.3	53.8	46.2	16161	no data	no data
Colma	San Mateo	1191	1623	1	634	347	201	134	335	54.7	60.0	40.0	511	no data	no data
Suisun City	Solano	26118	28856	6	12444	6851	3985	2664	6649	55.1	59.9	40.1	8572	no data	no data
Antioch	Contra Costa	90532	100957	48	43947	24875	14725	9187	23912	56.6	61.6	38.4	32481	no data	no data

CITIES WITH VOTES IN FAVOR OF PROP 21

This map shows the percentage of votes cast per city in favor of Prop 21 (votes yes). Every Bay Area incorporated city had at least 100 votes for and 100 votes against the proposition, so extremes of 0% and 100% votes in favor are not found at the city level. The average votes in favor for all cities was 10,500, and 57% of Bay Area supported the proposition with a majority vote (more than 50% votes yes).



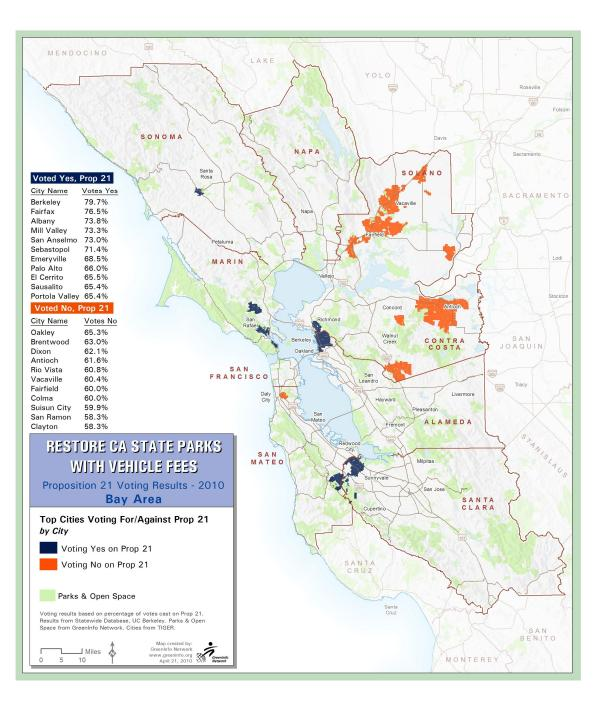
CITIES WITH MAJORITY VOTES IN FAVOR OF PROP 21

This map shows cities with greater than 50% votes in favor of Prop 21. The majority of voters in a given city support Prop 21 if more than 1/2 of the total votes cast were in favor. Over half (57%) of all cities in the Bay Area voted majority in favor of Prop 21; with considerable support spread throughout all nine counties. Seven percent of supported the proposition with > 2/3 majority and include Albany, Berkeley, Emeryville, Fairfax, Mill Valley, San Anselmo, and Sebastopol.



CITIES WITH THE HIGHEST PERCENTAGE OF VOTES FOR OR AGAINST PROP 21

This map shows the top Bay Area cities in support of or opposed to Prop 21. Not one Bay Area city had a unanimous approval for or against the proposition. Berkeley had the strongest support, with almost 80% of votes cast in favor (votes yes). Oakley had the strongest opposition to the proposition, with 65% of votes cast against (votes no). Cities in Solano and Contra Costa counties were strongly opposed; 10 of the 11 top cities voting against were in these two counties. Alameda and Marin counties had most of the cities (7 of 11) that strongly supported, and concentrated support appears spread throughout pockets in the Bay Area, contrary to the centralized opposition areas.



CITIES WITH THE HIGHEST PERCENTAGE OF VOTES FOR OR AGAINST PROP 21

						Top Citi	es Voted YI	ES on Prop	21						
	Population Population Precinct Registered Total Votes Prop 21, Prop 21, Voter Prop 21, Prop 21, Prop 21, Voter Prop 21,														
City Name	County Name	2000	2009	Count	Voters	Cast	Votes No	VotesYes	Total Votes	Turnout	Percent No	Percent Yes	Count	Parcel Count	Parcel Count
Berkeley	Alameda	102743	107178	99	78631	49640	9534	37423	46957	63.1	20.3	79.7	26279	no data	no data
Fairfax	Marin	7319	7434	6	5327	4217	938	3059	3997	79.2	23.5	76.5	3232	2938	113
Albany	Alameda	16444	16884	13	10212	7246	1820	5119	6939	71.0	26.2	73.8	4566	no data	no data
Mill Valley	Marin	13600	14006	10	9663	7499	1914	5250	7164	77.6	26.7	73.3	5697	5172	243
San Anselmo	Marin	12378	12644	8	8411	6622	1696	4588	6284	78.7	27.0	73.0	4874	4537	190
Sebastopol	Sonoma	7774	7734	-5	4720	3786	1053	2625	3678	80.2	28.6	71.4	3055	2617	150
Emeryville	Alameda	6882	10087	-5	5537	3202	963	2092	3055	57.8	31.5	68.5	1064	no data	no data
Palo Alto	Santa Clara	58598	64484	52	36076	27987	9153	17804	26957	77.6	34.0	66.0	18947	16646	825
El Cerrito	Contra Costa	23171	23440	11	14037	10576	3494	6637	10131	75.3	34.5	65.5	8740	no data	no data
Sausalito	Marin	7330	7532	6	5278	4055	1339	2526	3865	76.8	34.6	65.4	3316	2952	173
Portola Valley	San Mateo	4462	4671	3	3232	2565	852	1607	2459	79.4	34.6	65.4	1810	no data	no data

						Top Citi	es Voted N	O on Prop	21						
															Commercial
City Name	County Name	2000	2009	Count	Voters	Cast	Votes No	VotesYes	Total Votes	Turnout	Percent No	Percent Yes	Count	Parcel Count	Parcel Count
Oakley	Contra Costa	25619	34468	19	16296	8835	5580	2959	8539	54.2	65.3	34.7	11846	no data	no data
Brentwood	Contra Costa	23302	51908	28	25285	15863	9681	5674	15355	62.7	63.0	37.0	19440	no data	no data
Antioch	Contra Costa	90532	100957	48	43947	24875	14725	9187	23912	56.6	61.6	38.4	32481	no data	no data
San Ramon	Contra Costa	44722	63176	28	33894	22983	12850	9202	22052	67.8	58.3	41.7	21588	no data	no data
Clayton	Contra Costa	10762	10864	6	7406	5443	3069	2199	5268	73.5	58.3	41.7	4328	no data	no data
Colma	San Mateo	1191	1623	1	634	347	201	134	335	54.7	60.0	40.0	511	no data	no data
Dixon	Solano	16103	17573	5	8552	5485	3296	2009	5305	64.1	62.1	37.9	5736	no data	no data
Rio Vista	Solano	4571	8222	2	4808	3575	2122	1369	3491	74.4	60.8	39.2	4934	no data	no data
Vacaville	Solano	88625	96450	30	42998	27532	16174	10600	26774	64.0	60.4	39.6	28526	no data	no data
Fairfield	Solano	96178	106440	30	45005	26003	15178	10108	25286	57.8	60.0	40.0	31474	no data	no data
Suisun City	Solano	26118	28856	6	12444	6851	3985	2664	6649	55.1	59.9	40.1	8572	no data	no data

REPORTS BY COUNTY

COUNTY SUMMARY

		Precinct	Registered	Total Votes	Prop 21,	Prop 21,	Prop 21,	Voter	Prop 21,	Prop 21,	Parcel	Residential	Commercial
County Name	County Code	Count	Voters	Cast	Votes No	Votes Yes	Total Votes	Turnout	Percent No	Percent Yes	Count	Count	Count
Alameda	06001	947	762,241	466,593	192,964	253,785	446,749	61.2	43.2	56.8	387,028	no data	no data
Contra Costa	06013	688	533,075	352,192	182,592	156,127	338,719	66.1	53.9	46.1	341,103	no data	no data
Marin	06041	166	151,876	115,685	40,816	69,444	110,260	76.2	37.0	63.0	96,822	86,696	3,327
Napa	06055	132	69,884	47,821	24,434	21,312	45,746	68.4	53.4	46 .6	49,571	40,544	1,845
San Francisco	06075	589	466,414	284,625	102,047	168,609	270,656	61.0	37.7	62.3	200,808	140,357	2,463
San Mateo	06081	435	346,516	226,259	100,788	114,657	215,445	65.3	46.8	53.2	194,141	no data	no data
Santa Clara	06085	1,193	778,805	523,107	239,318	262,462	501,780	67.2	47.7	52.3	436,638	391,202	9,833
Solano	06095	174	195,935	120,153	66,233	50,040	116,273	61.3	57.0	43.0	136,536	no data	no data
Sonoma	06097	362	247,441	186,120	77,142	103,251	180,393	75.2	42.8	57.2	186,394	159,252	2,996
All Counties	Unassigned Areas	9	0	0	0	0	0	0.0	0.0	0.0	32,721	-	-
Total		4,695	3,552,187	2,322,555	1,026,334	1,199,687	2,226,021	66.9	46.6	53.4	2,061,762	-	-

Most votes in favor Prop 21, Marin County, 63.0% for Prop 21

Most votes against Prop 21, Solano County, 57.0% against Prop 21

Highest Voter Turnout, Marin County, 63.0% votes in favor of Prop 21

Lowest Voter Turnout, San Francisco County, 62.3% votes in favor of Prop 21

REPORTS BY PARCEL COUNT

PRCEINCT SUMMARY

						Precinct	ts with mo	re than 1.50	00 parcels	and votes f	or/against I	Prop 21					
Precinct ID	Precinct Key (Incl. Co Code)	CountyName	AssemD istrict	-	Senate District	Registered Voters	Total	Prop 21,	Prop 21, Votes Yes	Prop 21,	Voter Turnout	Prop 21, Percent No	Prop 21, Percent Yes	In City Boundary	Total Parcel	Residential Parcel Count	Commercial Parcel Count
54020	0609554020	Solano	8			2 2587		1252	877	2129	84.5				3,183	no data	no data
5045	060975045	Sonoma	1			697		223	317					Out	2,985		
5051	060975051	Sonoma	1			907	-		499		88.9			Out	2,954		
5044	060975044	Sonoma	1			1505	1144	374	741	1115	76.0	33.5	66.5	Out	2,827		40
3606	060753606	San Francisco	13	. 8	3 3	751	395	89	265	354	52.6	25.1	74.9	In	2,600	32	37
4002	060414002	Marin	6	. 6	5 3	1807	1416	331	1031	1362	78.4	24.3	75.7	Out	2,540	2169	
5016	060975016	Sonoma	1	. 6	5 2	1135	895	274	597	871	78.9	31.5	68.5	Out	2,370	1543	18
7515	060977515	Sonoma	1	. 6	5 2	1491	1140	355	756	1111	76.5	32.0	68.0	Out	2,356	1832	. 7
56010	0609556010	Solano	8	7	7 5	3404	2520	1445	985	2430	74.0	59.5	40.5	In	2,306	no data	no data
3343	060753343	San Francisco	13		3 3	813	498	176	294	470	61.3	37.4	62.6	In	2,302	78	3
27080	0609527080	Solano	7	7	7 2	2 2362	1245	662	540	1202	52.7	55.1	44.9	In	2,048	no data	no data
5021	060975021	Sonoma	1			905			479			38.0		Out	1,957		
5018	060975018	Sonoma	1	. 6	5 2	1884	1503	399	1073	1472	79.8	27.1	72.9	Out	1,949	1650	
3325	060813325	San Mateo	19	14	1 8	854	580	222	339	561	67.9	39.6	60.4	In	1,933	no data	no data
17105	0609517105	Solano	7	7	7 2	2 2097	1263	644	576	1220	60.2	52.8	47.2	In	1,847		
4008	060414008	Marin	6	. 6	5 3	2116	1661	381	1215	1596	78.5	23.9	76.1	Out	1,846	1592	
5104	060975104	Sonoma	7						520		57.8		52.7		1,842		
46055	0609546055	Solano	8	,			1490	808	635		65.3	56.0			1,830		
46130	0609546130	Solano	8					923	621		66.4	59.8			1,786		
35045	0609535045	Solano	8			2508		804	558		55.7	59.0			1,777		
54005	0609554005	Solano	8			2 2221			492			63.9	36.1		1,753		
0440	060130440	Contra Costa	15) 7	7 1705			354	1007	62.1	64.8	35.2		1,749		
27020	0609527020	Solano	7	· -	7 2	2 2106	1056	474	551	1025	50.1	46.2	53.8	In	1,724	no data	
3629	060753629	San Francisco	13				554	222	302	524	60.5	42.4	57.6	In	1,718		
17040	0609517040	Solano	7	,	7 2	2 2092	1149	610	491	1101	54.9	55.4	44.6	In	1,663		no data
	06055411052	Napa	7			1523	-		491			58.2	41.8		1,654		
43105	0609543105	Solano	8	10) 5	2409	1485	887	562	1449	61.6	61.2	38.8	In	1,652	no data	no data
23035	0609523035	Solano	8	10) 5	2176	1223	639	541	1180	56.2	54.2	45.8	In	1,639	no data	
17245	0609517245	Solano	7			2 2253		701	524	1225		57.2	42.8		1,624		
56110	0609556110	Solano	8	7		2326	1433	895	502	1397	61.6	64.1	35.9	In	1,622	no data	no data
1023	060971023	Sonoma	6	. 6	5 3	1858	1427	610	782	1392	76.8	43.8	56.2	Out	1,621	1580	2
17285	0609517285	Solano	7	7	7 2	2 2071	1088	592	461	1053	52.5	56.2	43.8	In	1,612	no data	no data
1123	060971123	Sonoma	7	. 6	5 2	1959	1772	653	1077	1730	90.5	37.7	62.3	In	1,577	1438	
35020	0609535020	Solano	8	10) 5	2001	1054	614	420	1034	52.7	59.4	40.6	In	1,573	no data	no data
4231	060854231	Santa Clara	23	15	5 13	3 2249	1445	674	684	1358	64.3	49.6	50.4	In	1,572		
43005	0609543005	Solano	8	10) 5	2169	947	544	370	914	43.7	59.5	40.5	In	1,560	no data	no data
4908	060974908	Sonoma	1	. 1	1 2	1936	1271	624	601	1225	65.7	50.9	49.1	In	1,557		
1005	060411005	Marin	6	. 6			1739	577	1079	1656	70.5	34.8	65.2	In	1,543		
27110	0609527110	Solano	7	7	7 2	2 2209	1451	643	750	1393	65.7	46.2	53.8	In	1,538	no data	no data
46035	0609546035	Solano	8	. 7			-	907	632			58.9	41.1		1,534		
17255	0609517255	Solano	7			2 2210		693	521		56.7	57.1	42.9		1,532		
27175	0609527175	Solano	7	7		1856	-	557	528		59.8	51.3	48.7		1,522		
7522	060977522	Sonoma	1			817		203	405			33.4		Out	1,517		
17150	0609517150	Solano	7			1447		342	356	IAUSS	0.0000000	49.0	51.0		1,509		
17280	0609517280	Solano	7			2 2273			543						1,508		

CITY SUMMARY

	Cities with more than 15,000 parcels and votes for/against Prop 21														
		Population	Population		Registered	Total Votes	Prop 21,	Prop 21,	Prop 21,	Voter	Prop 21,	Prop 21,	Total Parcel	Residential	Commercial
City Name	County Name	2000	2009		Voters	Cast	Votes No	VotesYes		Turnout		Percent Yes	Count		Parcel Count
San Jose	Santa Clara	894943	1006892	559	389121			120625				50.7			
San Francisco	San Francisco	776733	845559	589	466414			168609				62.3			
Oakland	Alameda	399484	425068		203468							65.2			
Fremont	Alameda	203413	215636							8		48.9			
Santa Rosa	Sonoma	147595	161496		76556					5.	41.4		,		
Vallejo	Solano	116760	121055	35	54052	31028		14281	29642						
Concord	Contra Costa	121780	124599		57237			16336				45.3			no data
Antioch	Contra Costa	90532	100957	48					23912						no data
Hayward	Alameda	140030	150878	77	54789	28730	14149	13368	27517	52.4	51.4	48.6	31,907	no data	no data
Fairfield	Solano	96178	106440	30	45005	26003	15178	10108	25286	57.8	60.0	40.0	31,474	no data	no data
Richmond	Contra Costa	99216	104513	55	42583	25156	11408	12623	24031	59.1	47.5	52.5	30,877	no data	no data
Sunnyvale	Santa Clara	131760	138826	68	54680	38135	17376	19400	36776	69.7	47.2	52.8	29,719	27311	737
Vacaville	Solano	88625	96450	30	42998	27532	16174	10600	26774	64.0	60.4	39.6	28,526	no data	no data
Livermore	Alameda	73345	84409	52	45663	29417	16289	12256	28545	64.4	57.1	42.9	26,543	no data	no data
Berkeley	Alameda	102743	107178	99	78631	49640	9534	37423	46957	63.1	20.3	79.7	26,279	no data	no data
Santa Clara	Santa Clara	102361	117242	61	46928	30842	13978	15484	29462	65.7	47.4	52.6	26,245	23292	741
Napa	Napa	72585	77831	65	37901	25736	13203	11550	24753	67.9	53.3	46.7	23,569	21295	1136
San Leandro	Alameda	79452	82472	46	40430	24152	12089	11040	23129	59.7	52.3	47.7	22,900	no data	no data
San Mateo	San Mateo	92482	96557	58	46220	30829	13994	15248	29242	66.7	47.9	52.1	22,153	no data	no data
Walnut Creek	Contra Costa	64296	65860	48	42394	31108	15121	14758	29879	73.4	50.6	49.4	21,954	no data	no data
Pleasanton	Alameda	63654	70097	45	40823	28102	14726	12342	27068	68.8	54.4	45.6	21,766	no data	no data
San Ramon	Contra Costa	44722	63176	28	33894	22983	12850	9202	22052	67.8	58.3	41.7	21,588	no data	no data
Daly City	San Mateo	103621	107099	35	36042	19394	9424	8868	18292	53.8	51.5	48.5	21,230	no data	no data
Petaluma	Sonoma	54548	57739	19	30131	23198	9690	12711	22401	77.0	43.3	56.7	20,370	18734	405
Brentwood	Contra Costa	23302	51908	28	25285	15863	9681	5674	15355	62.7	63.0	37.0			no data
Palo Alto	Santa Clara	58598	64484	52	36076	27987	9153	17804	26957	77.6	34.0	66.0	18,947	16646	825
Novato	Marin	47630	52921	32	29092	21481	9807	10709	20516	73.8	47.8	52.2	18,472	16681	584
Alameda	Alameda	72259	74683	48	41183	28423	11093	16089	27182	69.0	40.8	59.2			no data
Pittsburg	Contra Costa	56769	63771	30	25111	13486	7490	5406	12896	53.7	58.1	41.9	-		no data
Redwood City	San Mateo	75402	77819	42	34235	22437	9933	11468	220, 2500, 10	65.5	46.4	53.6	St. 110.5 (10.00)		
San Rafael	Marin	56063	58363	28	28724		300,000,000	12827	20668		2.55	62.1			
Milpitas	Santa Clara	62698	70817	33	80.000.000.000	(0.0000) 10000	2022 300	100000000000000000000000000000000000000	2 20 20 20 20 20			2000000			
Mountain View	Santa Clara	70708	74762	42	32549		22,732,752,752		22780	20000000	17.1.12	59.8			100000
Danville	Contra Costa	41715	43043	24	27486	10.0000.0000	11027	8656	2 2 2 200	74.1	56.0	44.0			
Union City	Alameda	66869	73977	33	30837	16750			15872		53.8	46.2			20,000 00,000
South San Francisco	San Mateo	60552	65020	500000	100000000000000000000000000000000000000	10,000,000,000	12 323 323	637.00	14623	2000000		48.7			
Cupertino	Santa Clara	50546	200100000000000000000000000000000000000		5.00000.00000	12 807 31 827	20 20 20 20	9123	500000000000000000000000000000000000000	93548358					
caperano	Janka Ciara	30346	33840		20820	10082	5/95	3123	1/910	09.0	49.1	30.9	15,614	14510	

DATA OBSERVATIONS AND SUGGESTED FUTURE RESEARCH

CITIES

- At first glance, votes for Prop 21 appear to be related to income and ethnicity
- Phase III could look at the median household income and/or ethnic breakouts of these cities and see if a correlation does exist
- White affluent cities (as a collective vs. individual voters) appear to be most in support
- Counties with a large number of protected lands appear to vote in favor (Example: Marin County)

STATE PARKS

- Does the proximity of a State Park affect voting results?
- 78% of cities within ½ mile of a state park voted 50% or more in favor of Prop 21
- 63% of precincts within 1/10th mile of a state park voted 50% or more in favor of Prop 21
- Phase III could look to expand distance thresholds and see if park correlation does exist